5 acres in beautiful Colorado! \$169 down payment \$147/month

PROPERTY DETAILS

37.3221, -105.5375

- APN: 70306880
- Size, Acres: 5
- GPS Coordinates: 37.3221, -105.5375
- County, State: Costilla County, Colorado
- Zoning: Estate Residential
- HOA Fees: No HOA

5375 Colorado

CLIMATE



Summer High: The July high is around 92 degrees

000

Rain: Averages 54 inches of rain a year



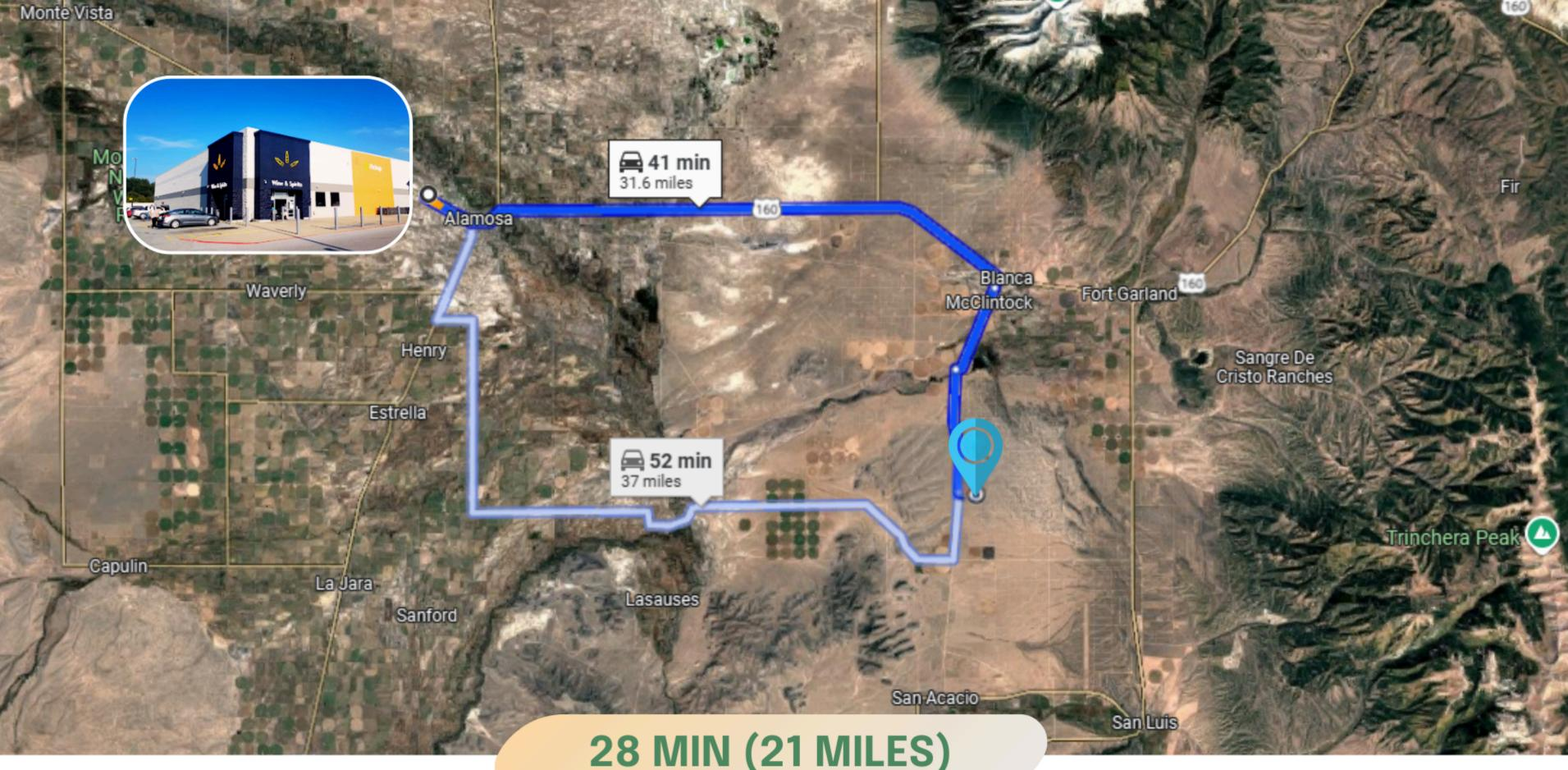
Winter Low: The January low is 30

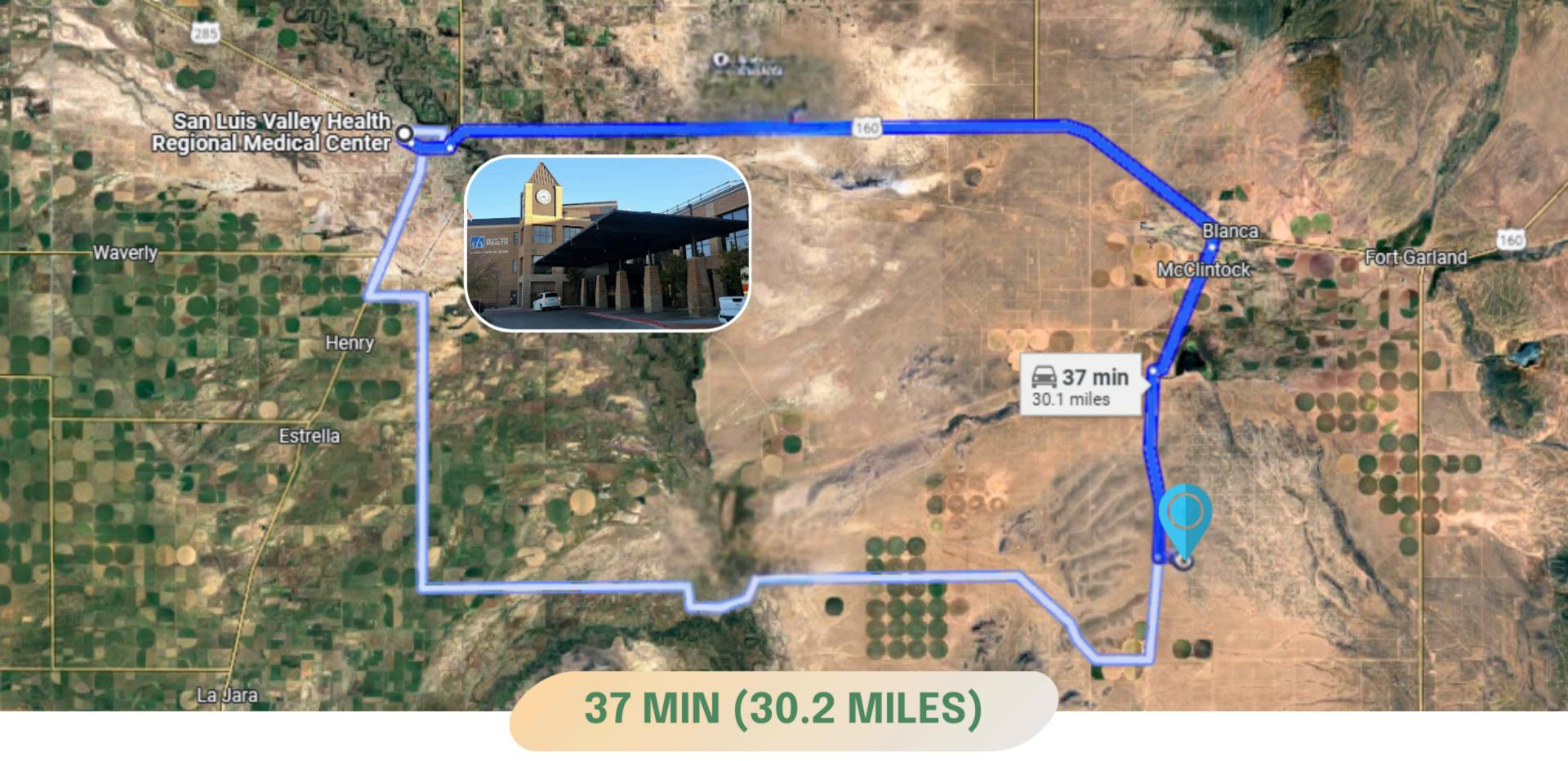
Snow: Averages 4 inches of snow a year

THIS PROPERTY IS 28 MIN (21 MILES) TO WALMART SUPERCENTER IN ALAMOSA, CO.

culebra Peak

28 MIN (21 MILES)





THIS PROPERTY IS 37 MIN (30.2 MILES) TO SAN LUIS VALLEY HEALTH REGIONAL MEDICAL CENTER IN ALAMOSA, CO.

San Acacio


THIS PROPERTY IS 33 MIN (30.3 MILES) TO GREAT SAND DUNES NATIONAL PARK AND PRESERVE IN DUNCAN, CO.

San Luis

Park



NEARBY AIRPORTS



Denver International Airport



We pride ourselves in making sure the process is simple, quick and stress-free for you!

> We offer easy financing as well as a discounted cash price!

VISIT US FOR MORE PROPERTY LISTINGS Q https://lifetimelandusa.com

YOU MAY ALSO REACHUS AT:

682-382-9719
sales@lifetimelandusa.com
Lifetime Land USA
Ilifetimeland_usa

Our mission is to turn your dream of becoming a landowner into a reality.